FILED TERRI ROSS COUNTY CLERK

SPECIAL ROAD USE AGREEMENT CONTRACT OCT 14 AM 11: 04

			UPSHUR COUNTY, TX.
THE STATE OF TEXAS	}	}	KNOW ALL MEN BY THESE PRESENTS: DEPUTY
COUNTY OF UPSHUR	}	}	NOW ALL MEN BY THESE PRESERVES. DEPUTY

The undersigned, Profrac Services, hereinafter referred to as First Party, enters into an agreement with Upshur County Commissioner of Precinct No. 3, Upshur County, and in order to get material to market it is necessary to use a portion of Upshur County roads located in Precinct No. 3, over which Commissioner has jurisdiction and obligation to maintain in good repair, and both parties being aware of possible damage to said roads as a result of hauling on and over same, enter into the following agreement:

1.

First Party agrees to use only that section of (described exact route, direction and miles in tenths)

From State Highway 155, turning east onto Mulberry Road, traveling .50 of a mile to the location.

2.

First Party agrees to use its vehicles in such a manner as not to block or interfere with other traffic on said road, so that said road will be open to travel by the public at all times.

3.

First Party agrees to grade, maintain and otherwise repair said road, using its own equipment, labor and materials, if any needed, during the duration of time that First Party is fracing from lands location in Precinct No. 3, Upshur County.

4.

First Party agrees to put said road back into same condition as it was prior to the commencement of hauling operations on the part of First Party.

5.

First Party agrees to POST PERFORMANCE BOND in the amount of \$-0-, to Upshur County Commissioner's Court to insure performance of agreement.

6.

Nothing herein shall be construed as a waiver by the Commissioner of the authority granted him by Article 6716, V.A.C.S., but the rights and authority granted the Commissioner by the terms of Article 6716, V.A.C.S., are expressly reserved by the Commissioner in the event First Party fails to abide by the conditions above set forth.

First Party Signature Profrac Services Michael Eubank

333 Shops Blvd., Suite 301

Street or Box

Willow Park, TX 76087

City, State and Zip Code

817-739-5231

Telephone

Issued by Annette M. Norton Valid September 29, 2022 to December, 29, 2022

PERMIT ISSUED NOT TO EXCEED 90 DAYS UNLESS OTHERWISE NOTED

A COPY OF THIS PERMIT MUST BE IN EVERY TRUCK BEING USED

FILED TERRI ROSS COUNTY CLERK

SPECIAL ROAD USE AGREEMENT CONTRACT OCT | 4 AM | 1: 04

THE STATE OF TEXAS	}	UPSHUR COUNTY
COUNTY OF UPSHUR	}	KNOW ALL MEN BY THESE PRESENTS:
Commissioner of Precinct No it is necessary to use a portion o which Commissioner has jurisdi	arty, enter 1_, Upsh of Upshur iction and damage to	rs into an agreement with Upshur County our County, and in order to get material to market County roads located in Precinct No1_, over obligation to maintain in good repair, and both a said roads as a result of hauling on and over
First Party agrees to use only that s	ection of (1. described exact route, direction and miles in tenths)
_1/4 mile on Rodgers Road off Hw		,
, <i>6</i>		
First Party agrees to use its vehice other traffic on said road, so that times.	les in suc said road	2. th a manner as not to block or interfere with will be open to travel by the public at all
equipment, labor and materials, is _hauling oilfield equipmentf	f any need from lands	3. therwise repair said road, using its own led, during the duration of time that First Party s location in Precinct No1_, Upshur County. 4.
First Party agrees to put said road commencement of hauling operat	back into	o same condition as it was prior to the ne part of First Party.
First Party agrees to POST PERFOCULTY Commissioner's Court to	ORMANO insure per	5. CE BOND in the amount of \$-0-, to Upshur rformance of agreement.
N		6.
Nothing herein shall be construed	as a waiv	er by the Commissioner of the authority

granted him by Article 6716, V.A.C.S., but the rights and authority granted the Commissioner by the terms of Article 6716, V.A.C.S., are expressly reserved by the Commissioner in the event First Party fails to abide by the conditions above set forth.

Folly Potter President		
First Party Signature		
R.O. Box 870		
Street or Box		
Ca-thage Ty 756 33 City, State and Zip Code		
903/693-4300		
Telephone/		
Texas Railvood Commission jobsite. Previously	Known a	25
Timber Tract/Property Owner Rodgers-Hillunit		
Issued by _Lisa Tefteller Valid _10/3/2022 to _1/3/2023		

PERMIT ISSUED NOT TO EXCEED 90 DAYS UNLESS OTHERWISE NOTED

COPY OF THIS PERMIT MUST BE IN EVERY TRUCK BEING USED

A TEMPORARY CULVERT MUST BE INSTALLED IN DITCH BEING USED FOR ACCESS TO LAND

DRIVEWAY PERMIT APPLICATION

FILED TERRI ROSS COUNTY CLERK

TO: THE UPSHUR COUNTY COMMISSIONERS COURT COUNTY OF UPSHUR GILMER, TEXAS

2022 OCT 14 AM 11: 04
UPSHUR COUNTY, TX.

PRECINCT: 2

DATE: October 10, 2022

DEPUTY

Formal notice is hereby given that Marlin Jones, whose principal address is 4785 Nelson Road, does hereby purpose to place a driveway culvert within the ROW of County Road Nelson. Proposed construction will begin, if approved, on or after the 31st day of October, 2022. I, Marlin Nelson, hereby attest that I have read the conditions set forth in this application and understand its contents. The culvert will be placed by County equipment and personnel. This is a new installation.

SIGNATURE:

TELEPHONE:903-239-1014

APPROVAL OF PERMIT APPLICATION

The Upshur County Commissioners Court offers no objection to the location on the right of way of your proposed <u>driveway culvert</u> for the address shown above. The proposed <u>driveway structure</u> will be 15"x20' culvert.

Recommended by		
APPROVED ON THIS	DAY OF	, 2022

FILED TERRIROSS COUNTY CLERK

DRIVEWAY PERMIT APPLICATION

TO: THE UPSHUR COUNTY COMMISSIONERS COURT

COUNTY OF UPSHUR

UPSHUR COUNTY, TX.

DEPUTY

COUNTY OF UPSHUR GILMER, TEXAS

PRECINCT 2

DATE October 10, 2022

Formal notice is hereby given that <u>Alpine Corps Corporation</u>, whose principal address is <u>(No Address Assigned)</u>, does hereby purpose to place a <u>driveway culvert</u> within the ROW of County Road <u>Poppy Rd</u>. Proposed construction will begin, if approved, on or after the <u>31st</u> day of <u>October</u>, 2022. I, <u>Alpine Corps Corporation (Chuck Dalton)</u>, hereby attest that I have read the conditions set forth in this application and understand its contents. The culvert will not be placed by County equipment and personnel. This is a new installation.

SIGNATURE: Nath Dalta Apine Corps Capital LLC TELEPHONE: 972-505-9689

APPROVAL OF PERMIT APPLICATION

ATTROVAL OF TERRITATION
The Upshur County Commissioners Court offers no objection to the location on the right of way of your proposed <u>driveway culvert</u> for the address shown above. The proposed driveway structure will be a
Recommended by
APPROVED ON THIS DAY OF, 2022.

DRIVEWAY PERMIT APPLICATION

-FILED TERRI ROSS COUNTY CLERK

TO: THE UPSHUR COUNTY COMMISSIONERS COURT COUNTY OF UPSHUR GILMER, TEXAS

2022 OCT 14 AM 11: 04

UPSHUR COUNTY, TX.

PRECINCT 3

DATE: September 6, 2022 DEPUTY
Texas) L.P., whose principal address is

Formal notice is hereby given that Midcoast G & P (East Texas) L.P., whose principal address is 1501 McKinney Street. Suite 600, Houston, TX 77010, does hereby purpose to place a culvert within the ROW of County Road Lemon Road. Proposed construction will begin, if approved, on or after the 7th day of September, 2022. I, Neil Nelson (Midcoast Representative), hereby attest that I have read the conditions set forth in this application and understand its contents. The culvert will not be placed by County equipment and personnel. This is a new installation.

SIGNATURE: TELEPHONE:713-444-1066

APPROVAL OF PERMIT APPLICATION

The Upshur County Commissioners Court offers no objection to the location on the right of way of your proposed <u>driveway culvert</u> for the address shown above. The proposed driveway structure will be a 18"x30" culvert.

Recommended by:	7_	_
APPROVED ON THIS	_ DAY OF	, 2022.

₹

DATE: September 27, 2022

Formal notice is hereby given that <u>Justin Margraves</u>, whose principal address is <u>4356 Buie Road</u>, does hereby purpose to place a <u>driveway culvert</u> within the ROW of County Road <u>Buie</u>. Proposed construction will begin, if approved, on or after the 15th day of <u>October</u>, 2022. I, <u>Justin Margraves</u>, hereby attest that I have read the conditions set forth in this application and understand its contents. The culvert will be placed by County equipment and personnel. This is a new installation.

SIGNATURE!

TELEPHONE: <u>/963-658-5822</u>□

APPROVAL OF PERMIT APPLICATION

The Upshur County Commissioners Court offers no objection to the location on the right of way of your proposed <u>driveway</u> culvert for the address shown above. The proposed driveway structure will be a ___culvert.

Recommended by

APPROVED ON THIS ____ DAY OF

DEPUTY

JERRI ROSS
COUNTY CLERK

1022 OCT 14 AM 11: 04

UPSHUR COUNTY, TX.
BY DEPUTY

From: Sent:

To:

Dabd Enterprizes <dabdllc@gmail.com> Monday, September 12, 2022 5:56 PM

Subject:

Road & Bridge Re: culvertagreementform2011 write in NEW.doc 2022 OCT 14 AM 11: 05

UPSHUR COUNTY, TX.

DEPUTY

DRIVEWAY PERMIT APPLICATION

TO: THE UPSHUR COUNTY COMMISSIONERS COURT **COUNTY OF UPSHUR** GILMER, TEXAS

PRECINCT	DATE _	9-12-22	
Formal notice is herel	by given that		
	• •	, whose principal	
address is6759			
hereby purpose to pla	ce a <u>driveway ci</u>	lvert within the RC)W of
County Road OA	Kwood	Proposed	
construction will begi	n, if approved, o	on or after the day o	f
9-12.	_, 20 22 I,		
Nata	lia Gibson	, hereby attest	that I
have read the condition			
understand its content	s. The culvert	x will/ will no	t be
placed by County equ			
installation extens			•
SIGNATURE:	1005		
TELEPHONE:	209.643.2584		

APPROVAL OF PERMIT APPLICATION

APPROVAL OF PERMIT APPLICATION

	<u>lvert</u> for the address show	objection to the location on the above. The proposed drive	
Recommended by	stiz		
APPROVED ON THIS	DAY OF	, 20	

APPROVAL

FILED TERRI ROSS COUNTY CLERK

DATE 10/03/2022

TO: Etex Telephone Coop., Inc. P.O. Box 130 Gilmer, TX 75644

2022 OCT 14 AM 11: 06

The Upshur County Commissioners Court offers no objections to the location on the right-of-way of your proposed New Fiber Optic line across Armadillo Rd., as shown by accompanying drawings an protice dated Approved, except as noted below:

DEPUTY

N/A ·

It is expressly understood that the Upshur County Commissioners Court does not purport, hereby, to grant and right, claim, title, or easement in or upon this county road; and it is further understood that in the future should for any reason Upshur County need to work, improve, relocate, widen, increase add to or any manner change the structure of this right-of-way line, this line, if affected, will be moved under the direction of the Upshur County Engineer and shall be relocated at the complete expense of the owner. Upshur County shall be notified a minimum of 48 hours prior to the beginning of any work.

All work on the county right-of-way shall be performed in accordance with the County Engineer's instructions. The installation shall not damage any part of the highway and adequate provisions must be made to cause minimum inconvenience to traffic and adjacent property owners. Special specifications for placing this line are as follows:

- 1. All ground lines are to be installed a minimum of 36 inches below the flowline of the adjacent drainage or borrow ditch.
- 2. All excavations within the right-of-way and not under surfacing shall be backfilled by tamping in 6 inch horizontal layers. All surplus material shall be removed from the right-of-way and the excavation finished flush with surrounding natural ground.
- 3. Lines crossing under surfaced roads and under surfaced cross roads within the right-of-way shall be placed by boring. Boring shall extend from crown line to crown line.
- 4. All lines under roads carrying pressure in excess of 50 psi shall be enclosed in satisfactory casing extending from right-of-way line to right-of-way line. Pipe used for casing may be of any type approved by the County Engineer and shall be capable of Supporting the load of roadbed and traffic and shall be so constructed that there will be no leakage of any matter through the casing for its entire length. Inside diameter of casing shall be at least 2 inches greater than the largest outside diameter of carrier pipe, joint or couplings. (Encasement is not required on lines installed 48 inches or greater below flowline.)
- 5. All lines, where practicable, shall be located to cross roadbed at approximately right angles thereto. No lines are to be installed under or within 50 feet of either end of a bridge unless approved by the County Engineer in writing. No lines shall be placed inside any culvert or within 10 feet of the closest point of same.
- 6. Parallel lines will be installed as near the right-of-way lines as is possible and no parallel line will be installed in the roadbed or between the drainage ditch and roadbed unless approved by the County Engineer in writing.
- 7. Overhead lines will have a minimum clearance of 18 feet above the road surface at point of crossing.
- 8. Operations along roadways shall be performed in such a manner that all excavated material be kept off the pavements at all times, as well as all operating equipment and materials. Do not use equipment or installation procedures which will damage any road surface or structure. The cost of any repairs to road surfaces, roadbed, structures or other right-of-way features as direct result of this installation will be borne by the owner of this line.
- 9. Barricades, warning signs, lights and flagmen, when necessary, shall be provided by the contractor or owner. One half of the traveled portion of the road must be open to traffic at all times. All traffic control shall be in accordance with the requirements of the current version of the Texas MUTCD.

Utilit	y compan	y shall install adec	quate erosion contro	l measures for an	y excavation work b	eing performed.

APPROVED:

Chairperson, Upshur County Commissioners Court

NOTICE OF PROPOSED INSTALLATION

Revised 11/30/10

NOTICE OF PROPOSED INSTALLATION PIPE AND/OR UTILITY LINES

DATE: 10/03/2022

TO: UPSHUR COUNTY COMMISSIONERS COURT c/o UPSHUR COUNTY ENGINEER UPSHUR COUNTY ROAD & BRIDGE DEPARTMENT P. O. BOX 730 Gilmer, TX 75644

EXPIRES:02/03/2023

Formal notice is hereby given that <u>Etex Telephone Coop.</u>, <u>Inc.</u> proposes to bore a <u>New Fiber Optic</u> line within the right-of-way of County Roads across <u>Armadillo Rd.</u>, as follows: Installing new fiber and duct on both sides of said county roads. All construction will be directionally bored at a min depth of 60" within the Upshur county Road and Bridge right-of-way.

The location and description of the proposed line and appurtenances is more fully shown by three copies of drawings attached to this notice. The line will be constructed and maintained on the County right-of-way as directed by the County Engineer in accordance with current Upshur County specifications.

Construction of this line will begin on or after the 7th day of October, 2022 and will be completed within 120 days of the date of approval.

Firm Etex Telephone Coop., Inc.

By <u>Caleb McNeil</u>

Title Right-of-way solicitor

Address P.O. Box 130 Gilmer, TX 75644

NOTE: 1. This form to be submitted in triplicate for each proposed installation.

- 2. The permit shall be in effect until the utility line is removed from the right of way.
- 3. Inform the County Engineer if work is not completed within this time

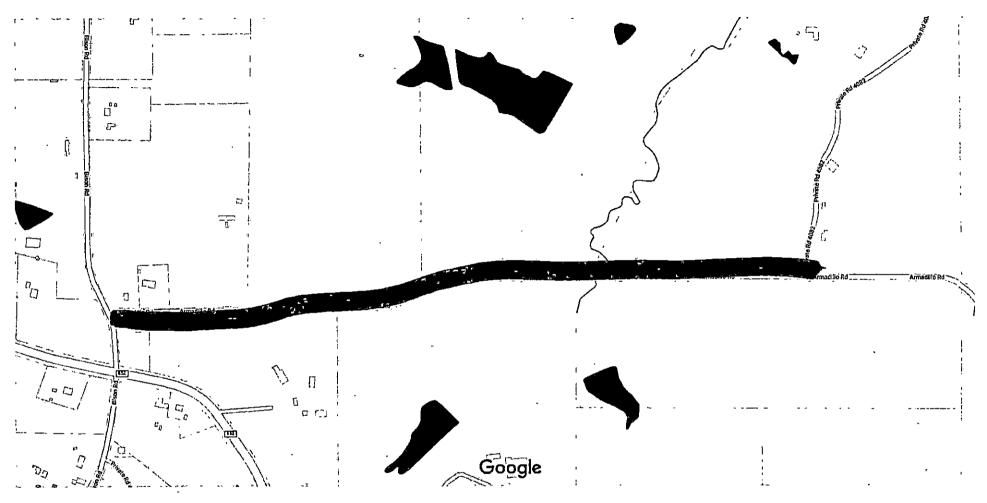
, Google Maps



imagery ©2022 Maxar Technologies, USDA/FPAC/GEO, Map data @2022 200 ft L______

10/3/22, 10:21 AM Google Maps

Google Maps



Map data @2022 200 ft ■_____

APPROVAL

TERRI ROSS COUNTY CLERK

DATE 10/05/2022

2077 OCT 14 AM 11: 06

The Upshur County Commissioners Court offers no objections to the location on the right-of-way of your proposed New Fiber Optic line across Arrowwood Rd., Seahorn Trail., as shown by accompanying thrawings and notice dated Approved, except as DEPUTY noted below:

N/A

TO: Etex Telephone Coop., Inc.

P.O. Box 130 Gilmer, TX 75644

It is expressly understood that the Upshur County Commissioners Court does not purport, hereby, to grant and right, claim, title, or easement in or upon this county road; and it is further understood that in the future should for any reason Upshur County need to work, improve, relocate, widen, increase add to or any manner change the structure of this right-of-way line, this line, if affected, will be moved under the direction of the Upshur County Engineer and shall be relocated at the complete expense of the owner. Upshur County shall be notified a minimum of 48 hours prior to the beginning of any work.

All work on the county right-of-way shall be performed in accordance with the County Engineer's instructions. The installation shall not damage any part of the highway and adequate provisions must be made to cause minimum inconvenience to traffic and adjacent property owners. Special specifications for placing this line are as follows:

- 1. All ground lines are to be installed a minimum of 36 inches below the flowline of the adjacent drainage or borrow ditch.
- 2. All excavations within the right-of-way and not under surfacing shall be backfilled by tamping in 6 inch horizontal layers. All surplus material shall be removed from the right-of-way and the excavation finished flush with surrounding natural ground.
- 3. Lines crossing under surfaced roads and under surfaced cross roads within the right-of-way shall be placed by boring. Boring shall extend from crown line to crown line.
- 4. All lines under roads carrying pressure in excess of 50 psi shall be enclosed in satisfactory casing extending from right-of-way line to right-of-way line. Pipe used for casing may be of any type approved by the County Engineer and shall be capable of Supporting the load of roadbed and traffic and shall be so constructed that there will be no leakage of any matter through the casing for its entire length. Inside diameter of casing shall be at least 2 inches greater than the largest outside diameter of carrier pipe, joint or couplings. (Encasement is not required on lines installed 48 inches or greater below flowline.)
- 5. All lines, where practicable, shall be located to cross roadbed at approximately right angles thereto. No lines are to be installed under or within 50 feet of either end of a bridge unless approved by the County Engineer in writing. No lines shall be placed inside any culvert or within 10 feet of the closest point of same.
- 6. Parallel lines will be installed as near the right-of-way lines as is possible and no parallel line will be installed in the roadbed or between the drainage ditch and roadbed unless approved by the County Engineer in writing.
- 7. Overhead lines will have a minimum clearance of 18 feet above the road surface at point of crossing.
- 8. Operations along roadways shall be performed in such a manner that all excavated material be kept off the pavements at all times, as well as all operating equipment and materials. Do not use equipment or installation procedures which will damage any road surface or structure. The cost of any repairs to road surfaces, roadbed, structures or other right-of-way features as direct result of this installation will be borne by the owner of this line.
- 9. Barricades, warning signs, lights and flagmen, when necessary, shall be provided by the contractor or owner. One half of the traveled portion of the road must be open to traffic at all times. All traffic control shall be in accordance with the requirements of the current version of the Texas MUTCD.

APPROVED: APPROVED: Chairperson, Upshur County Commissioners Court Revised 11/30/10

NOTICE OF PROPOSED INSTALLATION NOTICE OF PROPOSED INSTALLATION PIPE AND/OR UTILITY LINES

DATE: <u>10/05/2022</u>

TO: UPSHUR COUNTY COMMISSIONERS COURT c/o UPSHUR COUNTY ENGINEER UPSHUR COUNTY ROAD & BRIDGE DEPARTMENT P. O. BOX 730 Gilmer, TX 75644

EXPIRES:02/05/2023

Formal notice is hereby given that <u>Etex Telephone Coop.</u> <u>Inc.</u> proposes to bore a <u>New Fiber Optic</u> line within the right-of-way of County Roads across <u>Arrowwood Rd.</u>, <u>Seahorn Trail.</u>, <u>as</u> follows: Installing new fiber and duct on both sides of said county roads. All construction will be directionally bored at a min depth of 60" within the Upshur county Road and Bridge right-of-way.

The location and description of the proposed line and appurtenances is more fully shown by three copies of drawings attached to this notice. The line will be constructed and maintained on the County right-of-way as directed by the County Engineer in accordance with current Upshur County specifications.

Construction of this line will begin on or after the 12th day of October, 2022 and will be completed within 120 days of the date of approval.

Firm <u>Etex Telephone Coop.</u>, Inc.

By <u>Caleb McNeil</u>

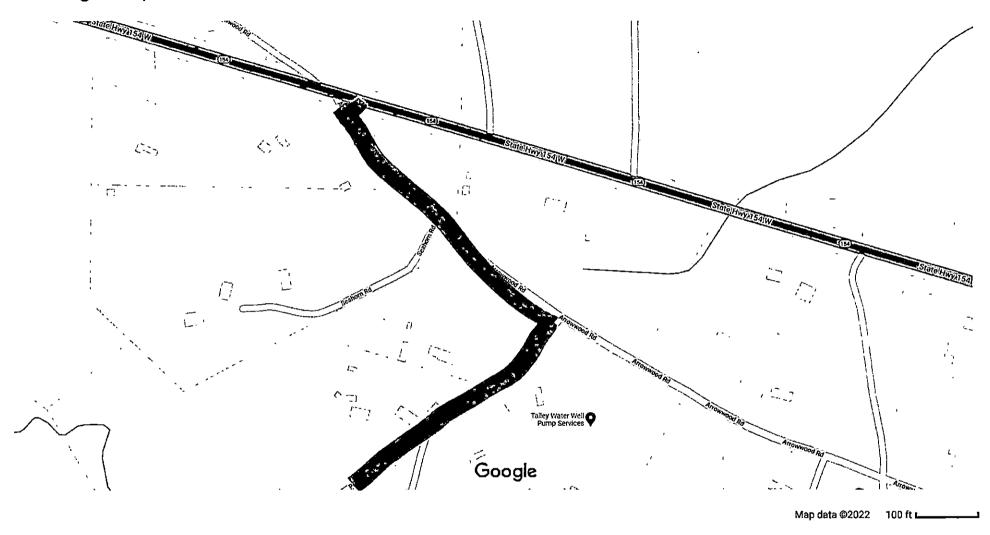
Title Right-of-way solicitor

Address P.O. Box 130 Gilmer, TX 75644


NOTE: 1. This form to be submitted in triplicate for each proposed installation.

- 2. The permit shall be in effect until the utility line is removed from the right of way.
- 3. Inform the County Engineer if work is not completed within this time

Google Maps



Google Maps



Imagery @2022 Maxar Technologies, Map data @2022 100 ft L



TO: Etex Telephone Coop., Inc.

P.O. Box 130 Gilmer, TX 75644

TERRI ROSS COUNTY CLERK

DATE 10/10/2022

2022 OCT 14 AM 11: 06

UPSHUR COUNTY, TX.

The Upshur County Commissioners Court offers no objections to the location on the right-of-way of your proposed New Fiber Optic line across Arrowwood Rd., as shown by accompanying drawings and not RY dated Approved, except as noted below:

DEPUTY

N/A

It is expressly understood that the Upshur County Commissioners Court does not purport, hereby, to grant and right, claim, title, or easement in or upon this county road; and it is further understood that in the future should for any reason Upshur County need to work, improve, relocate, widen, increase add to or any manner change the structure of this right-of-way line, this line, if affected, will be moved under the direction of the Upshur County Engineer and shall be relocated at the complete expense of the owner. Upshur County shall be notified a minimum of 48 hours prior to the beginning of any work.

All work on the county right-of-way shall be performed in accordance with the County Engineer's instructions. The installation shall not damage any part of the highway and adequate provisions must be made to cause minimum inconvenience to traffic and adjacent property owners. Special specifications for placing this line are as follows:

- 1. All ground lines are to be installed a minimum of 36 inches below the flowline of the adjacent drainage or borrow ditch.
- 2. All excavations within the right-of-way and not under surfacing shall be backfilled by tamping in 6 inch horizontal layers. All surplus material shall be removed from the right-of-way and the excavation finished flush with surrounding natural ground.
- 3. Lines crossing under surfaced roads and under surfaced cross roads within the right-of-way shall be placed by boring. Boring shall extend from crown line to crown line.
- 4. All lines under roads carrying pressure in excess of 50 psi shall be enclosed in satisfactory casing extending from right-of-way line to right-of-way line. Pipe used for casing may be of any type approved by the County Engineer and shall be capable of Supporting the load of roadbed and traffic and shall be so constructed that there will be no leakage of any matter through the casing for its entire length. Inside diameter of casing shall be at least 2 inches greater than the largest outside diameter of carrier pipe, joint or couplings. (Encasement is not required on lines installed 48 inches or greater below flowline.)
- 5. All lines, where practicable, shall be located to cross roadbed at approximately right angles thereto. No lines are to be installed under or within 50 feet of either end of a bridge unless approved by the County Engineer in writing. No lines shall be placed inside any culvert or within 10 feet of the closest point of same.
- 6. Parallel lines will be installed as near the right-of-way lines as is possible and no parallel line will be installed in the roadbed or between the drainage ditch and roadbed unless approved by the County Engineer in writing.
- 7. Overhead lines will have a minimum clearance of 18 feet above the road surface at point of crossing.
- 8. Operations along roadways shall be performed in such a manner that all excavated material be kept off the pavements at all times, as well as all operating equipment and materials. Do not use equipment or installation procedures which will damage any road surface or structure. The cost of any repairs to road surfaces, roadbed, structures or other right-of-way features as direct result of this installation will be borne by the owner of this line.
- 9. Barricades, warning signs, lights and flagmen, when necessary, shall be provided by the contractor or owner. One half of the traveled portion of the road must be open to traffic at all times. All traffic control shall be in accordance with the requirements of the current version of the Texas MUTCD.

10. Utility company shall install adequate erosion control measures for any excavation work being performed.

APPROVED:

Chairperson, Upshur County Commissioners Court

NOTICE OF PROPOSED INSTALLATION



NOTICE OF PROPOSED INSTALLATION PIPE AND/OR UTILITY LINES

DATE: 10/10/2022

TO: UPSHUR COUNTY COMMISSIONERS COURT c/o UPSHUR COUNTY ENGINEER UPSHUR COUNTY ROAD & BRIDGE DEPARTMENT P. O. BOX 730 Gilmer, TX 75644

EXPIRES:02/10/2023

Formal notice is hereby given that <u>Etex Telephone Coop.</u> <u>Inc.</u> proposes to bore a <u>New Fiber Optic</u> line within the right-of-way of County Roads across <u>Arrowwood Rd.</u>, as follows: Installing new fiber and duct on both sides of said county roads. All construction will be directionally bored at a min depth of 60" within the Upshur county Road and Bridge right-of-way.

The location and description of the proposed line and appurtenances is more fully shown by three copies of drawings attached to this notice. The line will be constructed and maintained on the County right-of-way as directed by the County Engineer in accordance with current Upshur County specifications.

Construction of this line will begin on or after the 12th day of October, 2022 and will be completed within 120 days of the date of approval.

Firm <u>Etex Telephone Coop., Inc.</u>

By Caleb McNeil

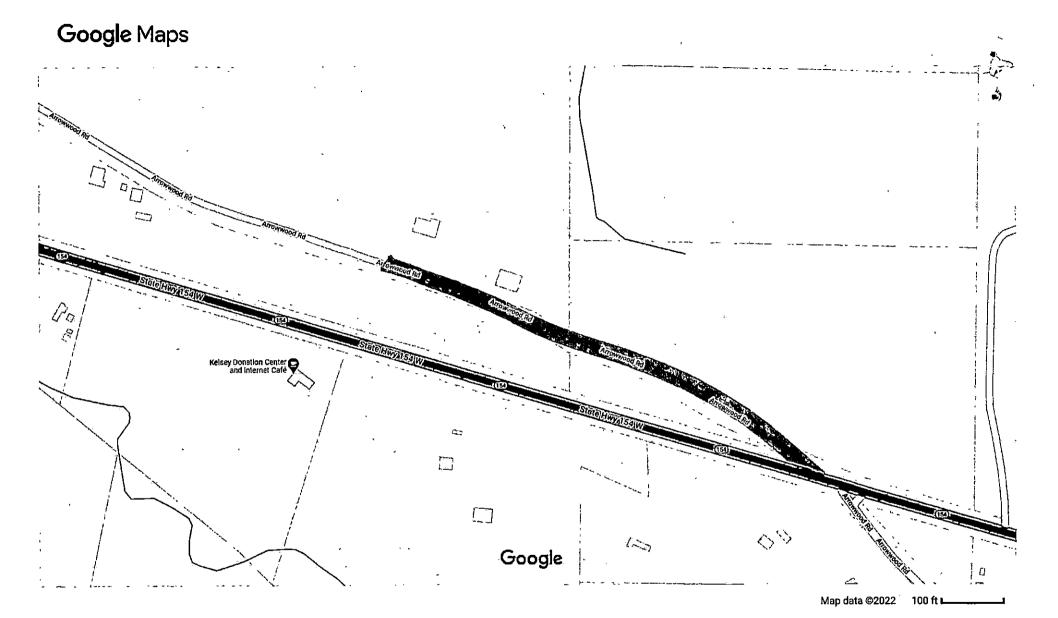
Title Right-of-way solicitor

Address P.O. Box 130 Gilmer, TX 75644

NOTE: 1. This form to be submitted in triplicate for each proposed installation.


- 2. The permit shall be in effect until the utility line is removed from the right of way.
- 3. Inform the County Engineer if work is not completed within this time

Google Maps



Google Maps

Google Maps



Imagery ©2022 Maxar Technologies, USDA/FPAC/GEO, Map data ©2022 100 ft L______